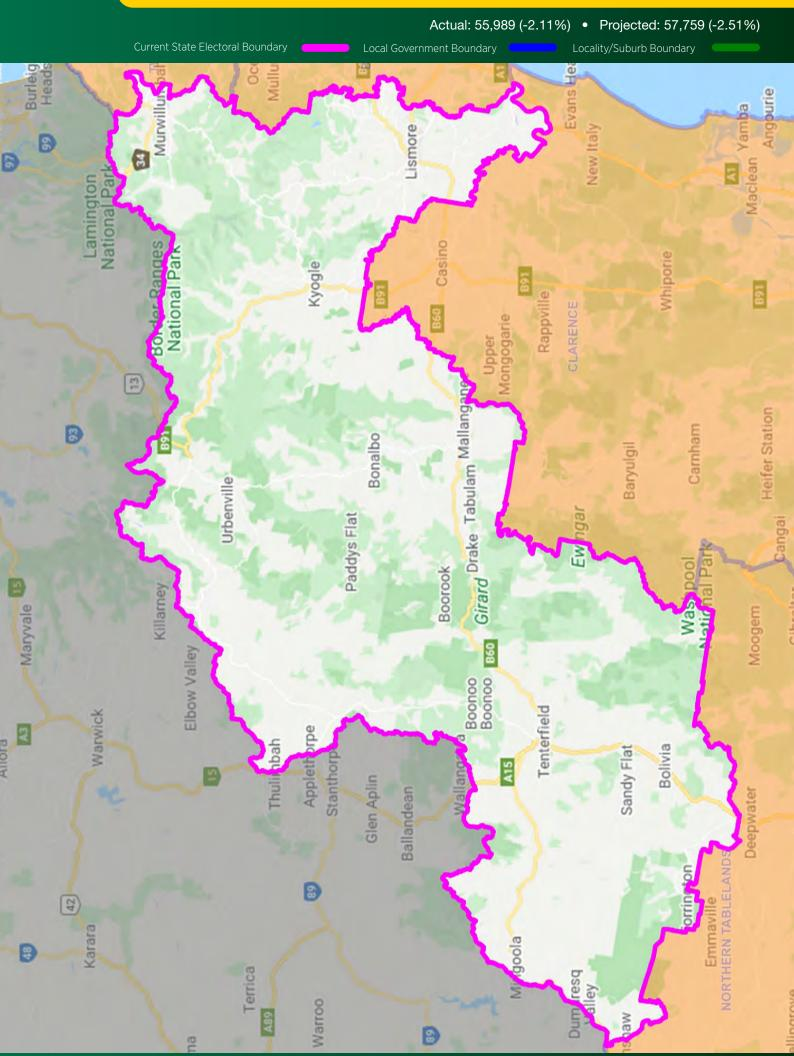
### **Electoral District of Lake Macquarie** - Suggested New Boundary Actual: 55,692 (-2.62%) • Projected: 59,160 (-0.14%) Current State Electoral Boundary Local Government Boundary Locality/Suburb Boundary West Wallsend Mulbring ng Mount Vincent Quorrobolong Killingworth Ca Heaton **B57** CESSNOCK B53 Warners Freemans Blackalls Park Waterhole alentine Toronto B53 Beln -Pacific Mwy Martinsville Wangi Wangi Cooranbong Swansea B53 Caves Bea Morisset Murrays Beach Mandalong Gwandalan Manhering Fark Catherine Lemon Tre Hill Ba A43 M1 Dooralong Lake Munmorah A43 Jilliby Charmhaven

# **Electoral District of Lane Cove** - Suggested New Boundary Actual: 59,888 (+4.71 %) • Projected: 61,582 (+3.95%) MZ ¥4 Woolwich Lindfield Lane Cove Longueville Riverview Lane Lane Cove West ST LINDFIELD **Linley Point** Cane Cove River A38 Hunters Hill Huntleys Cove East Ryde Henley M2 Wacquarie Hospital Gladesville DRUMMOYNE North Ryde Tennyson A3 Putney Marsfield A3 berty Grove

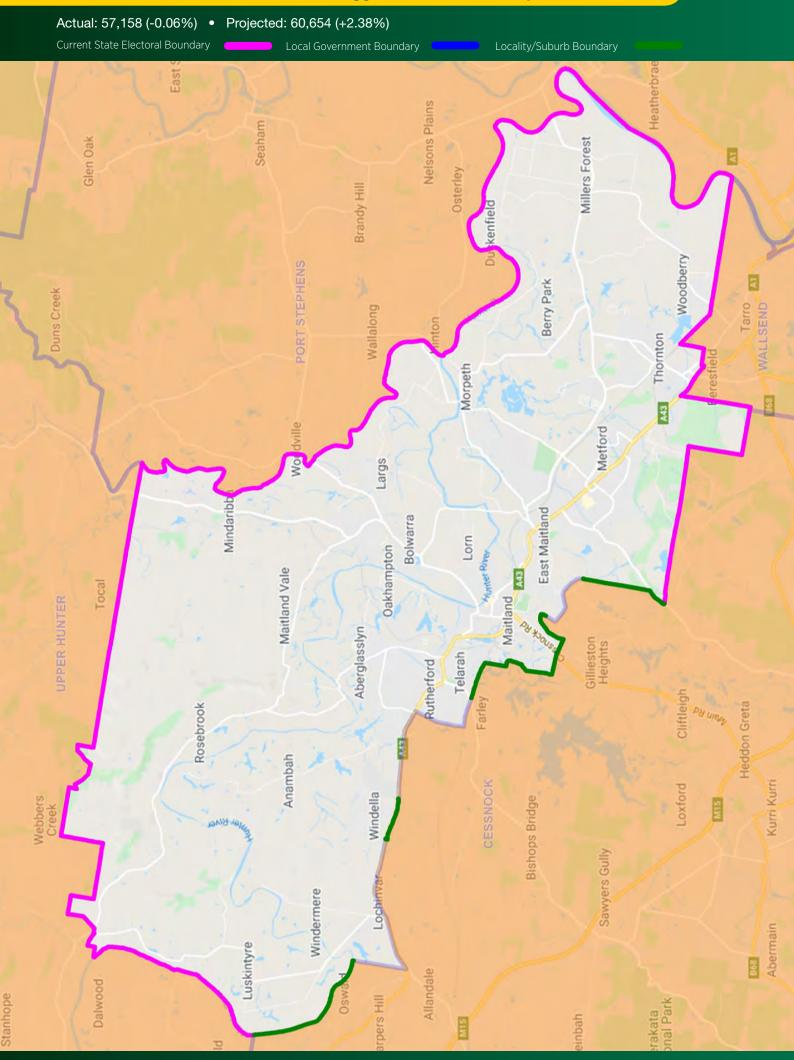
### **Electoral District of Lismore** - NO CHANGE



# **Electoral District of Liverpool** - Suggested New Boundary Projected: 58,901 (-0.58%) Actual: 54,355 (-4.96%) • Liverpool Hospita Casula Lurnea Glenfield Ashcroft PH Ainqualle DA WH ру евиом Hoxton Park Rd A28 Macquarie Links BONNYRIGG e M7 Green Valley Prestons Hinchinbrook Edmondson Park Bardia Hoxton Park Rd Hoxton Park Carnes Hill Horningsea Park Compasture Rd Middleton Grange Forest Lawn Memorial Park West Hoxton ARM ARION LO Edinondson Ave

# **Electoral District of Macquarie Fields** - Suggested New Boundary Actual: 54,415 (-4.86%) • Projected: 57,524 (-2.90%) Current State Electoral Boundary Local Government Boundary Locality/Suburb Boundary Glenfield ong Point Canterbury Rd 1S ploseH Macquarie Victoria Rd Kentlyn Minto Heights Harolds Macquarie M31 Ingleburn Cumberland Rd Bardia TEMOLOW OWNER Minto Campbelltown Rd Bow Bowing PH ONORPHI M31 Suamaero, Woodbine Spittire Dr Raby Varroville Eagle Vale RabyRd **Eschol Park** Claymore Leppington wood Is

## **Electoral District of Maitland** - Suggested New Boundary



# **Electoral District of Manly** - Suggested New Boundary Actual: 59,685 (+4.36%) • Projected: 60,594 (+2.28%) Current State Electoral Boundary Local Government Boundary Locality/Suburb Boundary Narraweena renchs Forest Beacon Hill Dee Why Allambie Pitt Rd Heights North Brookvale Curl Curl WAKEHURST Curl Cur Freshwater 🗚 Freshwater Beach 😜 Queensclif Manly Vale North Balgowlah Kenneth Rd Balgowiah Rd A8 Sydney Rd Seaforth Fairlight Balgowlah Shelly Reach Manly Balgowlah Heights Clontarf **Dobroyd Head** NORTH SHORE Mosman Hornby Lighthouse

## **Electoral District of Maroubra** - Suggested New Boundary Actual: 57,879 (+1.20%) • Projected: 58,620 (-1.05%) Current State Electoral Boundary Coogee Rosebery HEFFRON Kingsford astlakes Daceyville Mascot. M1 South Coogee PG. Sydney Airport Maroubra Rd Pagewood Banksia St M1 Eastgardens Botany Maroubra , Malabar Hillsdale Headland Banksmeadow National Park nds Foreshore Rd Matraville Botany Rd Malaba OCKDALE Chifley Port Botany Phillip Bay Little Bay Botany Bay La Perouse CRONULLA Kamay Botany Bay National Fark vra Point Carain Cook Dr

### **Electoral District of Miranda** - Suggested New Boundary Actual: 59,404 (+3.87%) • Projected: 60,675 (+2.42%) Current State Electoral Boundary Local Government Boundary Locality/Suburb Boundary Bever Caringbah **Taren Point** Allawah Parraweens Rd Sylvania Waters ٧ Blakehurst Sylvania Miranda South Port Hacking Rd Box Rd Kangarod Point Kingsway Hurstville Grove Sylvania Rd CRONULLA FOREST RA Sylvania Rd Gymea DH OLLOS Kareela Oyster Bay Oatley 9 Como 0 Jannali Toronio parade Soldiers Rd Tudar Rd Bonnet Bay OAY STRIOT Fowler & Loftus -ugarno Woronor Illawong Padstow Georges River HILLPleights Woronora Bangor ye **Ifords Point** National Park

# **Electoral District of Monaro** - NO CHANGE Actual: 57,772 (+1.01%) • Projected: 60,385 (+1.93%) M23 KIAMA GOULBURN COOTAMUNDRA Gundagai A25 Canberra Tumut SOUTH COAS Queanbeyan **WAGGA WAGGA** Batlow Namac gi National Park Batemans Bay arumba o Mogo Broulee Cabramurra Moruya Adaminaby **ALBURY** Cooma Narooma Wadbilliga National Park Jindabyne Berridale Bermagui Kosci uszko National Park Bega At Tathra Merimbula Bombala Delegate Eden

# **Electoral District of Mount Druitt** - Suggested New Boundary Actual: 54,550 (-4.62%) • Projected: 55,273 (-6.70%) Current State Electoral Boundary Local Government Boundary Locality/Suburb Boundary Colebee ot Shalvey Luxford Rd Hassall Grove Bidwill Dean Park Lethbridge Park Oakhurst Blackett Jersey Rd Jersey Rd Glendenning Hebersham Emerton Plumpton Powers ST MARYS Power St halan Whalan serve Nurragingy Rese Doonside Luxford Rd N Parade Rooty Hill Mount Druitt M7 Bungarribee A44 Minchinbury Arn M7 M MULGOA

### **Electoral District of Mulgoa** - Suggested New Boundary Actual: 54,588 (-4.55%) • Projected: 59,343 (+0.17%) /Bardia MB Eder Horningsea Prest LIVERPOOL Horsley Park Abbotsbi Green Hoxton Park Cecil Hills Denham Court ST MARYS Oxley Park Mount Druitt Rooty Hill Minchinbury Mount Vernon **Erskine Park** Kemps Creek Leppington Austral Rossmore Catherine Field Badgerys Creek Claremont NARELLAN Orchard Hills Bringelly Luddenham Jaroisontown PENRITH South Penrith 8 Glenmore Park 49 Greendale Mulgoa Wallacia Theresa Park Lapstone Nepean Glenbrook Silverdale Warragamba **BLUE MOUNTAINS** Warragamba Dam 🖸 Werombi

## **Electoral District of Murray-Darling** - Suggested New Electoral District

Actual: 57,932 (+1.29%) • Projected: 58,159 (-1.83%)

Current State Electoral Boundary Local Government Boundary Locality/Suburb Boundary Weilmoringle Enngonia Tibooburra Wana Milparinka Bourke B76 Brewarrina B71 Louth Packsaddle White Cliffs 871 Cobar Cubba Wilcannia A32 Broken Hill BARWON A32 Menindee **NEW SOUTH** Renmark .20 A20 A39 WAGGA W Ngarkat Albury A79 Rural City of

#### **Electoral District of Myall Lakes** - NO CHANGE Actual: 57,649 (+0.80%) • Projected: 60,292 (+1.77%) Current State Electoral Boundary Yippin Creek Sancro Bagnoo 856 Wauchope Forest Byabarra Cells River Bulga nnes View Comboyne Laurieto Tapin Tops **Kippaxs** Cooplacurripa National Park Dingo Forest Baxters Ridge Upper PORT MACQUARIE Mooral Creek Killabal Lansdowne Crowdy Bay National Park Knorrit Wherrol Flat Woko Meling. Caffreys Flat National Park Cochernook Coneac Wingham Mount George Harrington Cundletown Taree Mannin Point Bundoo Kimbriki **UPPER HUNTER** Tinonee Vale Old B Barrington lbora Copeland ıd Diamo Gloucester Kiwarrak Bea Bindera Krambach Hallidays P Forbesdale Nabiac ucca Wauka Stratford Waukivor Bunyah Avon River Willina ichester Upper Karuah River Wards River Coolongolook Wallis Island Terreel Upper Myall Wallingat Monkerai National Park Blueys Feach A1 Fosterton vall River Topi Topi Smiths L Nooroo Bulahdelah Dungog 13/all Lake Seal pucks Crawford Myall Lakes River Booral National Park robba Mungo Bruni Nerong Limeburners Creek

Clarence Town

# **Electoral District of Narellan** - Suggested New Electoral District Actual: 53,151 (-7.07%) • Projected: 63,266 (+6.79%) Current State Electoral Boundary Local Government Boundary Locality/Suburb Boundary Bringelly Rossmore Austral MULGOA Leppington Catherine Field A9 MACQUARIE FIEL Oran Park Varroville Gledswood Hills Cobbitty Harrington Park Eschol Park Smeaton rownlow Hill Grange Eagle Vale WOLLONDILLY Narellan A9 The Australian otanic Garden Camde Grasmere CAMPBELLTOWN Mount Annan Campbell Spring Farm Nepean River Cawdor Camden South Ambarvale Glen Alpine B69 Camden Park Menangle Park

# **Electoral District of Newcastle** - Suggested New Boundary Actual: 58,026 (+1.46%) • Projected: 60,508 (+2.13%) Worimi Williamtown Fullerton Cove Cabbage Tree Rd NEWCASTLE B63 Worimi Fern Bay Fullerton Cove Kooragang Newcastře Hunter Rives Kooragang **A15** Mayfield B63 Tomago mbton Ro A15 Wara ah A43 of Newcastle University A43 Kotara Hext am 2

#### **Electoral District of Newtown** - Suggested New Boundary Actual: 58,839 (+2.88%) • Projected: 59,608 (+0.62%) Current State Electoral Boundary Local Government Boundary Locality/Suburb Boundary Sydney Crck Crown St Surry Hills Hyde Park O Zetland CHINATOWN Waterloo ezija Beaconsfield Epson Ro Waterloo Campus Prince Alfred Park Redfern **Technology** Sydney Aquarium Sydney University Regent St Darling Harbour C Darlington Ultimo A36 Cleveland St Powerhouse Museum Eveleigh Alexandria of Sydney Glebe neville SAINT PETERS holling A36 Ersk uwopus Jubilee Park Playground Royal Prince Alfred Hospital Newtown A36 Camp ydenham St Peters Salisbury Rd A34 Annandale Edgeware Rd Bridge Rd is notenhol nore Rd Enmore Stanmore Lilyfield Styles St Catherine St A34 Trafalgar St 0 Victoria Rd Leichhardt perry St Crystal St Petersham Norton St Marrickville Allen St pg anotagn Marion St Wardell Rd

wisham

ch Hill

is due 40

TNIO

#### **Electoral District of North Shore** - Suggested New Boundary Actual: 56,787 (-0.71%) • Projected: 58,826 (-0.70%) Current State Electoral Boundary Vaucluse Nielsen Park Dobroyd Head Middle Head Balgowlah Georges Head Balgowlah GEORGES Anddle Head Rd AS Awaba St Bradleys Head THE SPI CLIFTON A8 SPIT JUNCTION **A8** EAUTY POINT Taronga Zoo Sydney COMIES Rd Cremorne Cremorne Kurraba Point Castlecrag 0 Neutral Bay Northbridge DA SALITADA RO Kirribilli BridgeClimb Sydney 6 Cammeray EW Couriers To for India - Sydney The Rock Lavender Bay Luna Park Sydney 💿 Willoughby North Sydney Crows Nest Point Pacific Hwy Union St Naremburn Barangaroo Willoughby W Waverton d Reserve Wollstonecraft Balmain East M2 GORE HILL Artarmon BALMAIN Birchgrove Balmain hwood

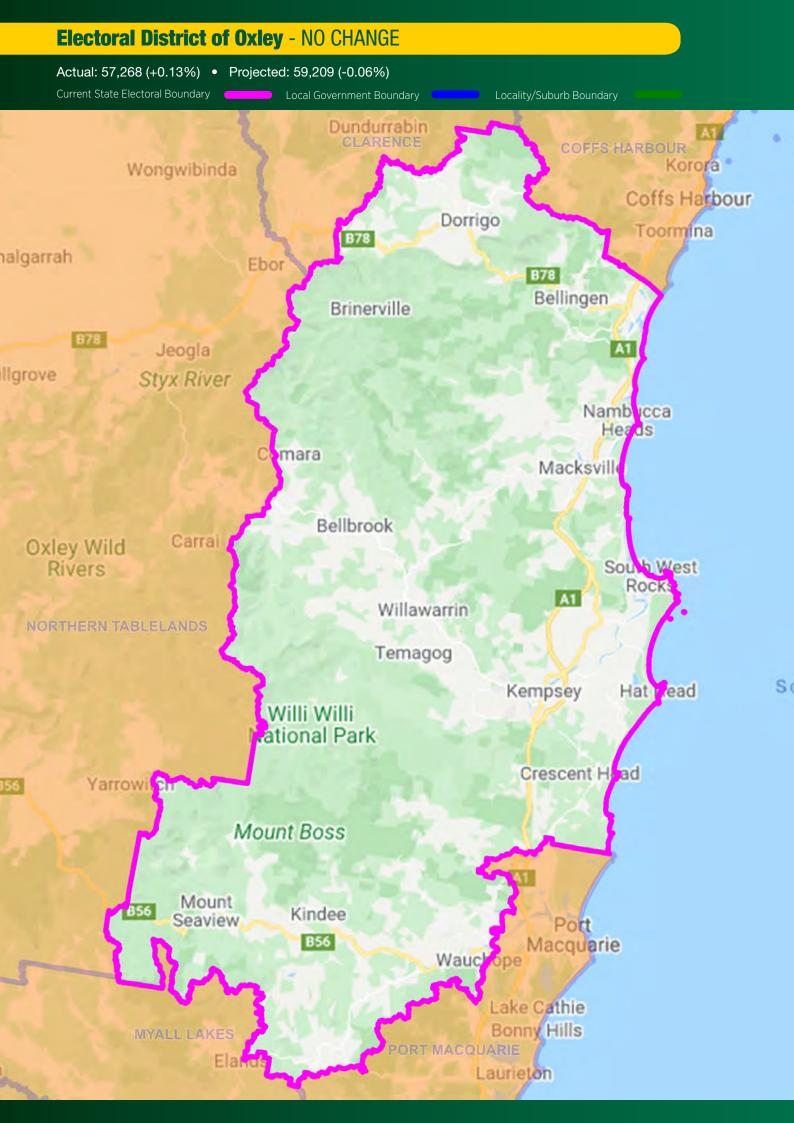
# **Electoral District of Northern Tablelands** - Suggested New Boundary

Actual: 57,235 (+0.07%) • Projected: 58,015 (-2.07%) Local Government Boundary Locality/Suburb Boundary 876 Park Guy Fa Nationa LISMORE A15 Stantho Glen Innes Armidale Walcha Uralla B76 Ashford Inverell Gilgai Tamworth Copeton Quirindi Warialda Bingara Goondiwindi 42 North Star Gravesend Gunnedah Moree Pallamallawa A39 Narrabri Garah The Pilliga Boomi Wee Waa Weemelah **B76** Burren A39 Mungi Thallon (4) ne By

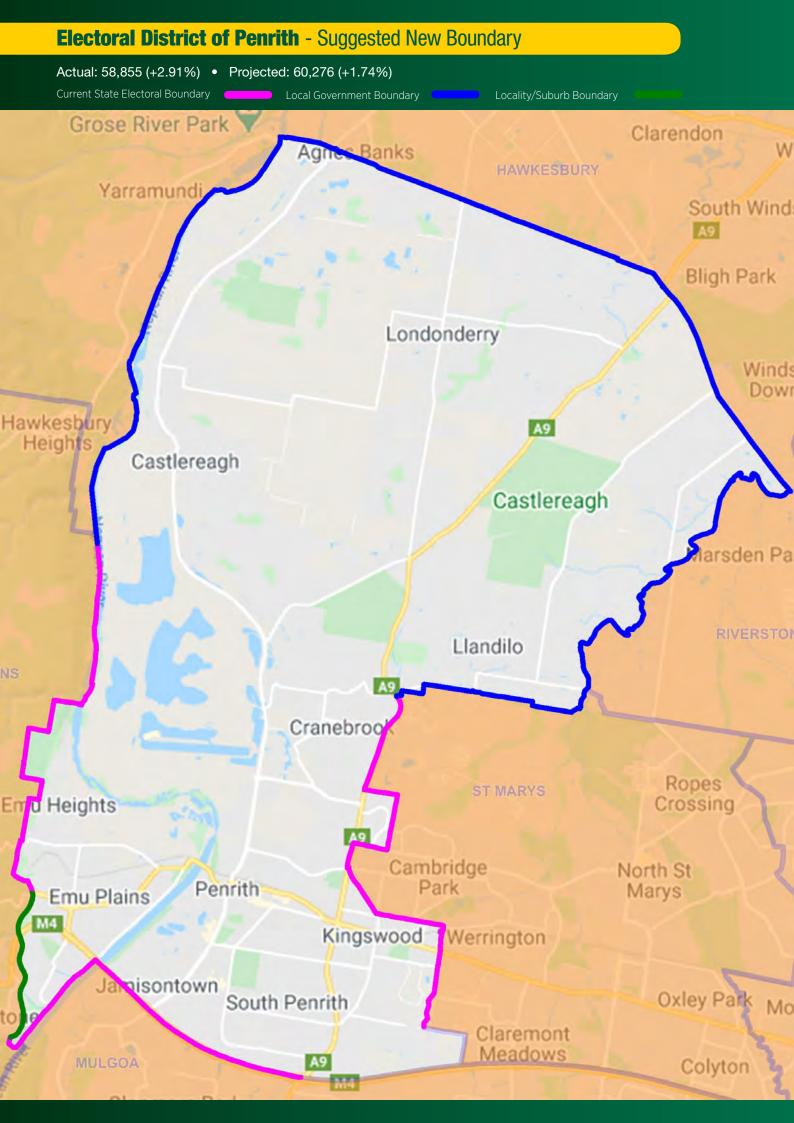
# **Electoral District of Oatley** - Suggested New Boundary Actual: 58,161 (+1.69%) • Projected: 58,445 (-1.35%) Kogarah Bay Bardwell Valley Parklands Carss Pa Carrs Bush Park Allawah Blakehurst M Ę South Hurstville Connells Point Kyle Bay Hurstville Grove KOGARAH Penshurst EV Oyster Bay Oatley Mortdale lenry Lawson Dr. Gannons Park Peakhurst Heights Peakhurst Belmore Rd Forest Rd Salt Pan Reserve Lugarno Illawong Padstow Heights

## **Electoral District of Orange** - NO CHANGE

Actual: 56,894 (-0.52%) • Projected: 58,952 (-0.49%) Current State Electoral Boundary Local Government Boundary Locality/Suburb Boundary Har Goolma Blayney Carcoar Orange Stuart Town Mandurama Mumbil Bodangora Dripstone Cadia Canobolas Borenore A32 Wellington Larras Lee Molong Geurie B81 Cumnock A32 Manildra Toogong B81 Billimari Wambangalang Toongi obley Bumberry Goobang National Park Gooloogong Cookamidgera Mandagery Eugowra Tomingley Alectown Trewilga Peak Hill A39 Parkes Goonumbla Mulyandry Daroobalgie Forbes Gunningbland Bruie Plains Garema 7 Pullabooka Bogan Gate Mirrinya Wirrinya Trundle Jemalong Tull more Warroo Albert Fifield cher



#### **Electoral District of Paramatta** - Suggested New Boundary Actual: 56,308 (-1.55%) • Projected: 60,776 (+2.59%) Current State Electoral Boundary Local Government Boundary Locality/Suburb Boundary Denist Wentwo Midson Rd Melrose Newington George Kendall Riverside Park Dundas Valley Blaxland Riverside Park Stevens St Ermington ... AUBURN Alexander St Spurway St Kissing Point Rd DH KUOND ¥e Eyans ad South St **9**6 Silverwater Carlingford Kirby St Jenkins Rd South St Rydalmere Adderton Rd Telopea South St SVA MISINIT Dundas Camellia Bettington Ro Oatlands Western Sydney University Rosehill Gardens The King's School S Clyde Rosehill Isabella Sr Hassall St A40 A40 A28 BRICKFIELD HILL North Permanta Macarthur St Harris Park N HOCKS Rd Granville parkes St Prince Alfred umberland Hospital Square Parramatta W ROCKS RID A44 A28 Department pital Holroyd Parramatta Murugan Temp



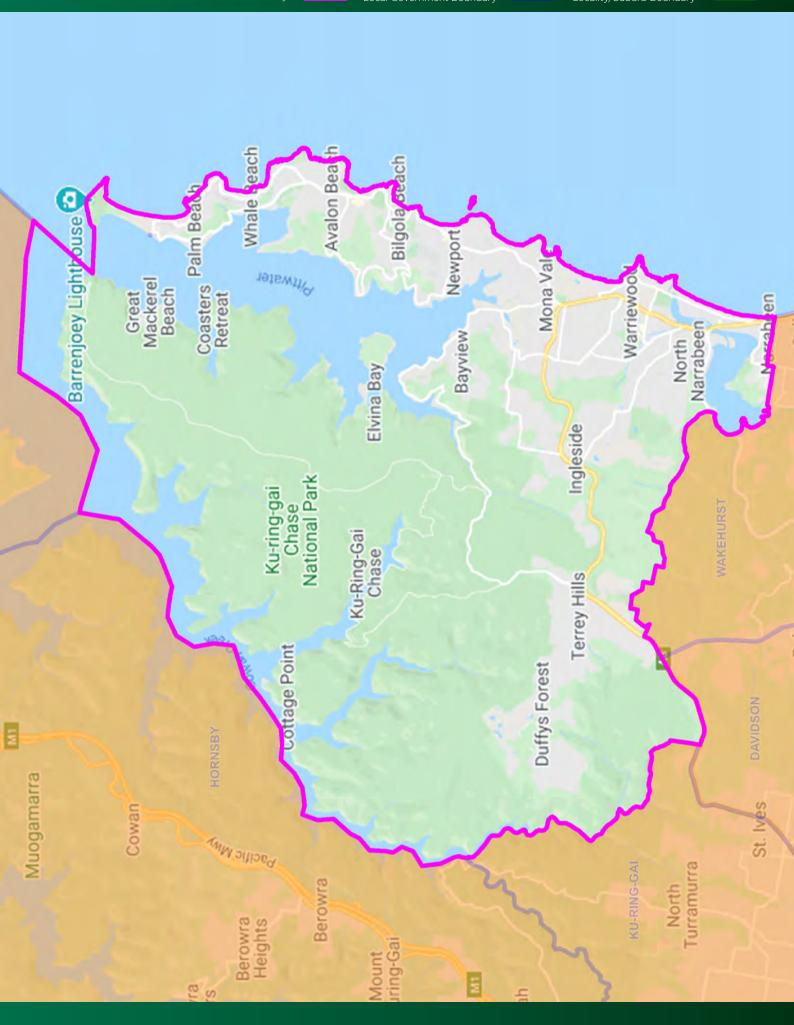
### **Electoral District of Pittwater - NO CHANGE**

Actual: 56,327 (-1.51%) • Projected: 56,914 (-3.93%)

Current State Electoral Boundary

Local Government Boundary

Locality/Suburb Boundary

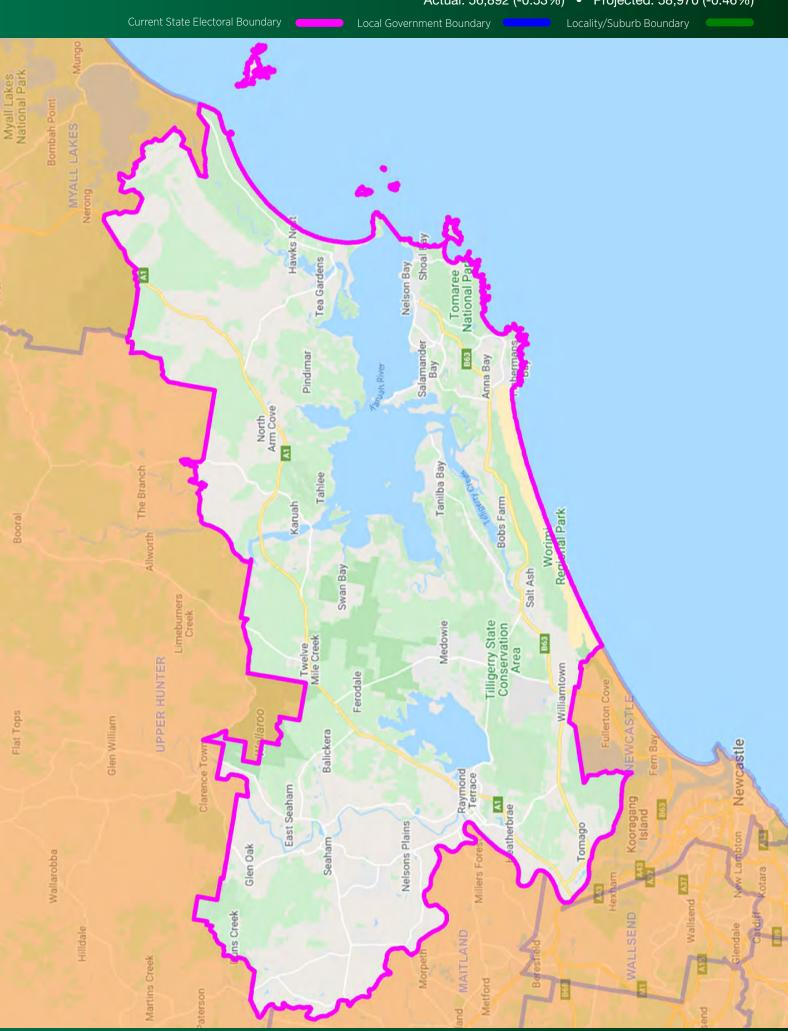


#### **Electoral District of Port Maquarie** - NO CHANGE Actual: 60,580 (+5.92%) • Projected: 63,710 (+7.54%) Current State Electoral Boundary Gum Scrub Bellangry Rollands Plains Ballengarra Cooperabung eburners Upper Pappinbarra Creek Telegraph Point Bellangry A1 Pappinbarra Mortons Creek Blackmans Hollisdale Point Kindee Fernbank Creek Pappinbarra Port Long Flat Macquarie Beechwood Pipeclay Sancrox Yippin Creek Thrumster Bagnoo 856 g Creek Lake Innes Broken Bago Bago Bluf National Pa Byabarra A1 Lake Cathie **Bulls Ground** Herons Creek Bonny Swans Crossing Logans Crossing Comboyne Upsalls Creek Kew Laurieton labakh Kerewong Dunbog Batar Creek Middle Brother National Park Coorabakh Upper Hannam Vale National Park Lansdowne Johns River Lansdowne A1 Crowdy Ba National Pa ansdowne Lansdowne Forest Melinga opernook **MYALL LAKES** Crowdy He Kundle Kundle Brimbin Harrington Cundletown Taree Manning Point

Dumaresq

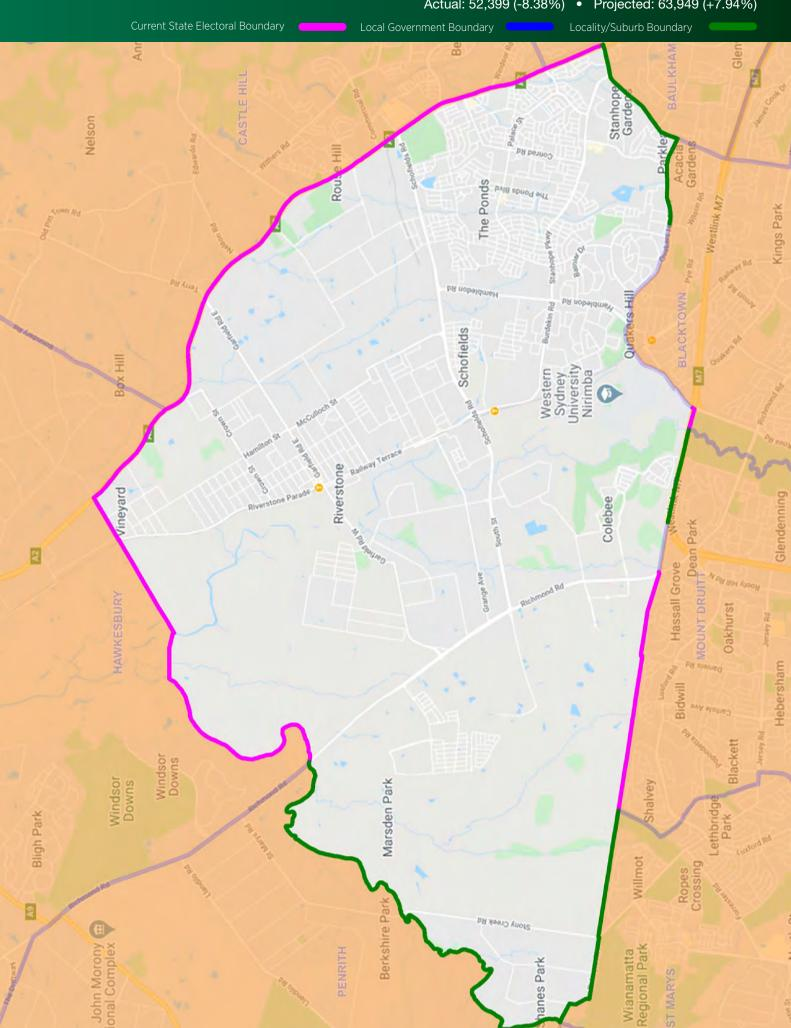
### **Electoral District of Port Stephens** - NO CHANGE

Actual: 56,892 (-0.53%) • Projected: 58,970 (-0.46%)



#### **Electoral District of Prospect** - Suggested New Boundary Actual: 58,079 (+1.55%) • Projected: 58,739 (-0.85%) Current State Electoral Boundary old Gu Constitution H Winston Hills Fairfield East entworthville A28 Old Toongabbie South SEVEN HILLS Yennora Wentw Guildford AZ8 AGRANVILLE Merrylands Voodpar West Foongabbie Fairfield Pendle Hill FAIRFIELD Greys Girraween Old Prospect Rd Fairfield Heights M4 Smithfield Greysianos Rd Seven Hills Pemulwuy Fairfield West Gipps Ro CABRAMATTA A44 15 Hesself Store Hay Wetherill St Wetherill Park Raging Waters Sydney Temporarily closed Paserior Ry Prairiewood Victoria St HONIAS BY LIBOUS OLD Prairio Vale Qo Nature Reserve Great Western Hwy Alimosa Rd Prospect Victoria St **Bossley Park** The Horsley Dr. Arndell Park PH 8101.03 Ferretz Ra Western Sydney Parklands Horsley Park msley Hill City Farm Westink My ecil Park

## **Electoral District of Riverstone** - Suggested New Boundary Actual: 52,399 (-8.38%) • Projected: 63,949 (+7.94%) Current State Electoral Boundary Local Government Boundary Locality/Suburb Boundary An



### **Electoral District of Rockdale** - NO CHANGE Actual: 56,609 (-1.02%) • Projected: 59,229 (-0.03%) Current State Electoral Boundary Rosel Earlwood Bayview AND CANTERBURY Mascot Turrella Bardwell Valley Sydney Airport Forest Rd Arncliffe A36 y North M1 Botany Banksia Stoney Creek Rd Bestic St Bexley Rockdale Ba Brighton-Le-Sands KOGARAH MAROUBRA Kogarah A1 Monterey Allawah severley Park Ramsgate Beach TLEY Ramsgate Rd Botany Bay Carss Pork Sans Souci rst Sandringham St **Dolls Point** Sandringham Riverside D A1 MIRANDA

### **Electoral District of Seven Hills** - NO CHANGE

Actual: 53,790 (-5.95%) • Projected: 55,130 (-6.94%) Current State Electoral Boundary Local Government Boundary Locality/Suburb Boundary Mndsor Rd Baulkham Northmead A28 Westmead Private Hospital Constitution Hill BAULKHAM HILLS Winston Hills Darcy Rd A28 Old Toongabbie A40 Pendle Hill Toongabbie Bella Vista Girraween PROSRECT Station Rd Johnson Ave Best Rd Kings Langley Seven Hills Ellam Dr BLACKTOWN Емпросопре во

#### **Electoral District of Shellharbour** - Suggested New Boundary Actual: 57,004 (-0.33%) • Projected: 59,137 (-0.18%) Current State Electoral Boundary 4 eare Heights Port Kembla Wollongong Wollongong Keiraville Shellharb Reflections Killalea Reserve Lake Illawarra Shell Cove Warilla Barrack Heights Figtree Farmborough Unanderra Heights ENEWBIII OYEY Berkeley Blackbutt Cordeaux Dunmore AT (1) Jamberoo Action Park Oak Flats 8 Escarpment Kembla Mawarra Koonaw Haywards Bay Kembla Yallah Dapto Albion M Albion Park Terry St Dombarton Horsley Curramore Wongawil Macquarie North Yellow Rock Avondale Marshall Tullimbar Mount Treetop Walk Minnamurra & Rainforest Centre Knights Hill Tongarra Macquarie Avon WOLLONDILLY Mount Murray Upper Nepean A48

#### **Electoral District of South Coast** - NO CHANGE Actual: 57,524 (+0.58%) • Projected: 60,653 (+2.38%) Current State Electoral Boundary Local Government Boundary Locality/Suburb Boundary Tolwong Illaroo Bomaderry Ettrema South Nowra Culburra KIAMA Bear h Curranon Huskisson Jerrawangala National Park olijah St Georges Vincentia Yerriyong Basin Hyams Beach Tianjara A1 Nerriga Sussex In Corang Bendalong MONARO Endrick Lake Copica Wog Wog Milton Mollymook SOUTH COAST Ulladu Yadboro Flat Rock Budawang ational Park Bimberamala Termeil National Park Mogood Bawley Point A1 Kig Cu Towan Pebbly Teach Boyne Depot each Nelligen South Durras uckenbowra

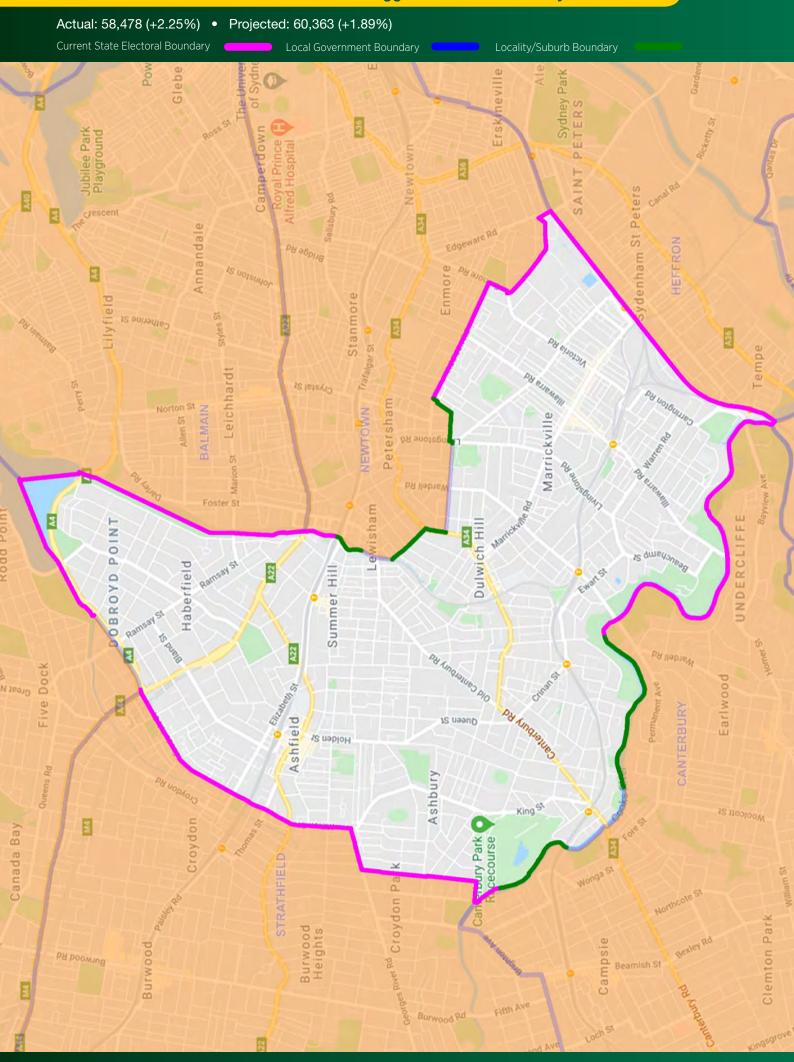
### Electoral District of St Marys - Suggested New Electoral District Projected: 59,145 (-0.17%) Actual: 56,323 (-1.52%) Current State Electoral Boundary Bidwil Mount Druitt Heber Carllele Ave Blackett Whalan Shalvey Emerton Lethbridge Park Great We Carpenter St. Whalan Luxford Rd Shepherd St Oxley Park Colyton Willmot Ropes Deprintary Pre North St Marys Regional Park Wianamatta Quoen St Memre Rd Christie St Wernington Rd MULGOA A44 Claremont Meadows S sddig Cambridge Werrington Park County Werrington py tuey VictoriaSk O'Connoll St Jordan Springs Werrington Kingswood Oxford St BR MOGUNA Cranebrook

Ě

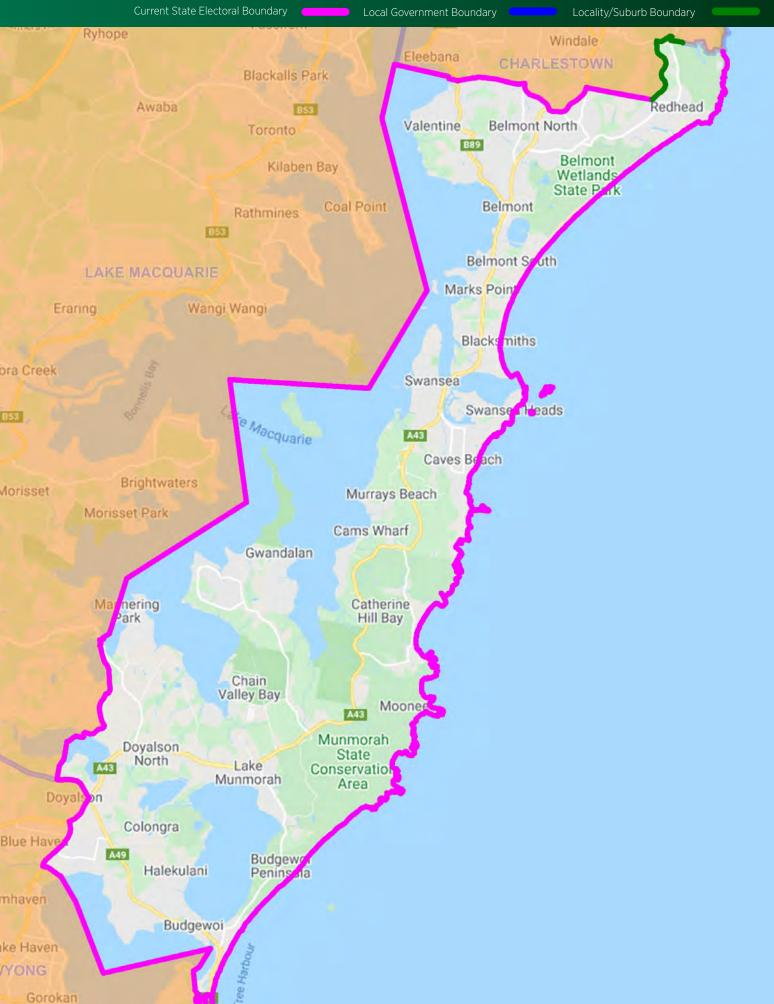
SIGN LOIN

#### **Electoral District of Strathfield** - Suggested New Boundary Actual: 57,082 (-0.19%) • Projected: 58,371 (-1.47%) Current State Electoral Boundary Local Government Boundary Locality/Suburb Boundary Wareemba Five Dock yous Rd W Ashfield SUMMER HIL Croydon Rd Ashbury MA Croydon Canada Bay Canterbury Park Georges River Rd Croydon Pa Burwood Burwood Burwood Rd patterson St. Fifth Ave Burwood Rd A22 Second A Enfield The Boulevarde Strathfield THINGH BO Strathfield Park Strathfield Belfield Albyn Rd Strathfield The Crescent Water St Homebush SVA SIIISW Barker Rd ArthurSt Cosgrove Rd A22 Pemberton St Homebush West 2 Greenacre 9 AUBURN Rookwood Waterloo Rd

# **Electoral District of Summer Hill** - Suggested New Boundary

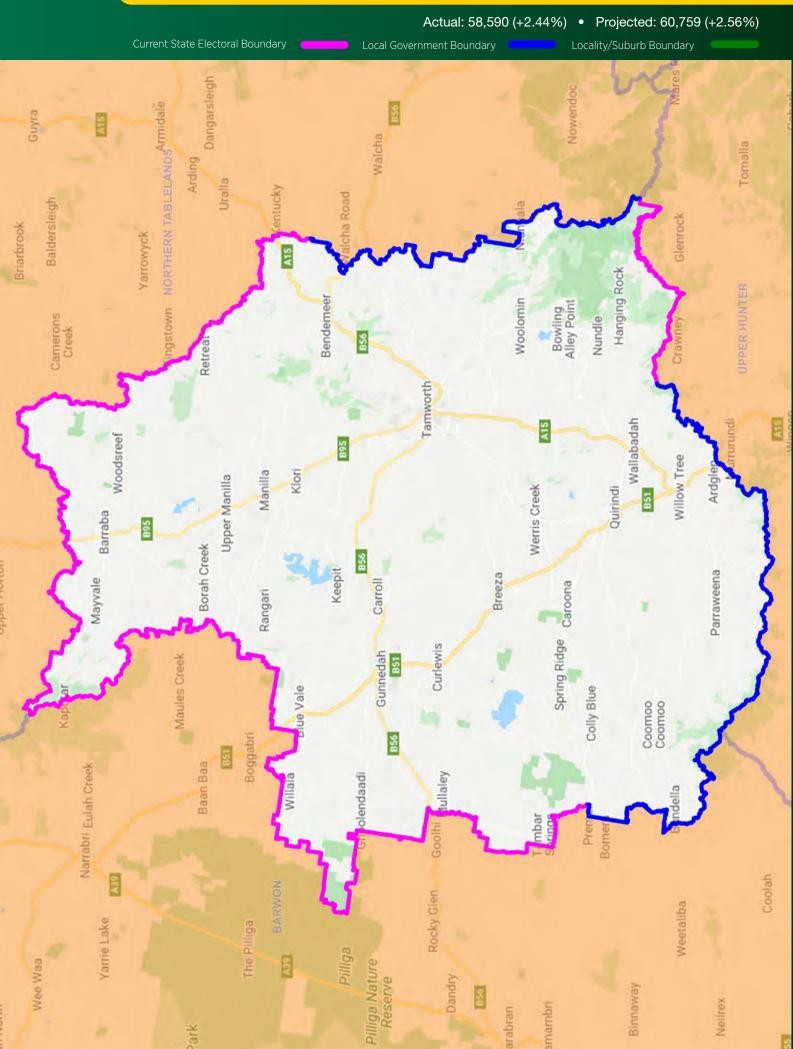


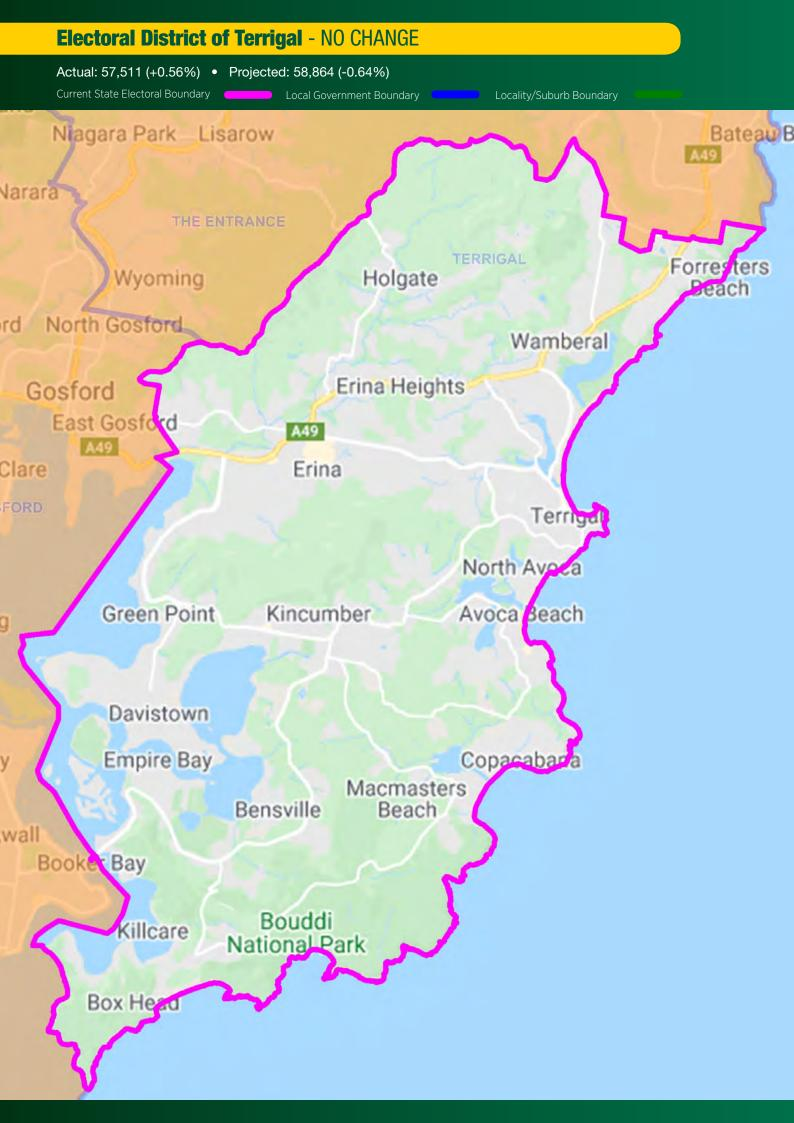
#### **Electoral District of Swansea** - Suggested New Boundary Actual: 59,167 (+3.45%) • Projected: 60,638 (+2.35%) Current State Electoral Boundary Locality/Suburb Boundary Local Government Boundary Ryhope Windale Eleebana CHARLESTOWN Blackalls Park



#### Electoral District of Sydney - Suggested New Boundary Actual: 56,952 (-0.42%) • Projected: 58,429 (-1.37%) Current State Electoral Boundary Locality/Suburb Boundary Bradley Luna Park Sydney Kirribilli NORTH SHORE Reserve Pylon Lookout BridgeClimb Sydney Barangaroo Reserve Balmain East Mrs Macquarie's Chair The Rocks MIA Couriers To 2 India - Sydney Royal Botanic Gardens M1 gowman St SEA LIFE Potts Point Sydney Aquarium Darling Point A4 Elizabeth Bay Hyde Park Parling Harbour Rushcutte Bay VAUCLUSE Powerhouse Museum Double Bay Goulburn St Darlinghurst opundary St CHINATOWN Glebe Albion St Ultimo University he University Technology Paddington of Sydney Sydney Surry Hills Moore Park Rd oollahra Cleveland St **NEWTOWN** Prince Queen St Alfred Park Oxford St Sydney Cricket Ground Darlington Redfern Centennial Park Eveleigh Moore Park Hillsong Church Lang Rd Waterloo Campus Centennial Park Waterloo Moore Fearnley Park Golf Grounds Royal Randwick Racecourse Alexandria Zetland

# **Electoral District of Tamworth** - Suggested New Boundary





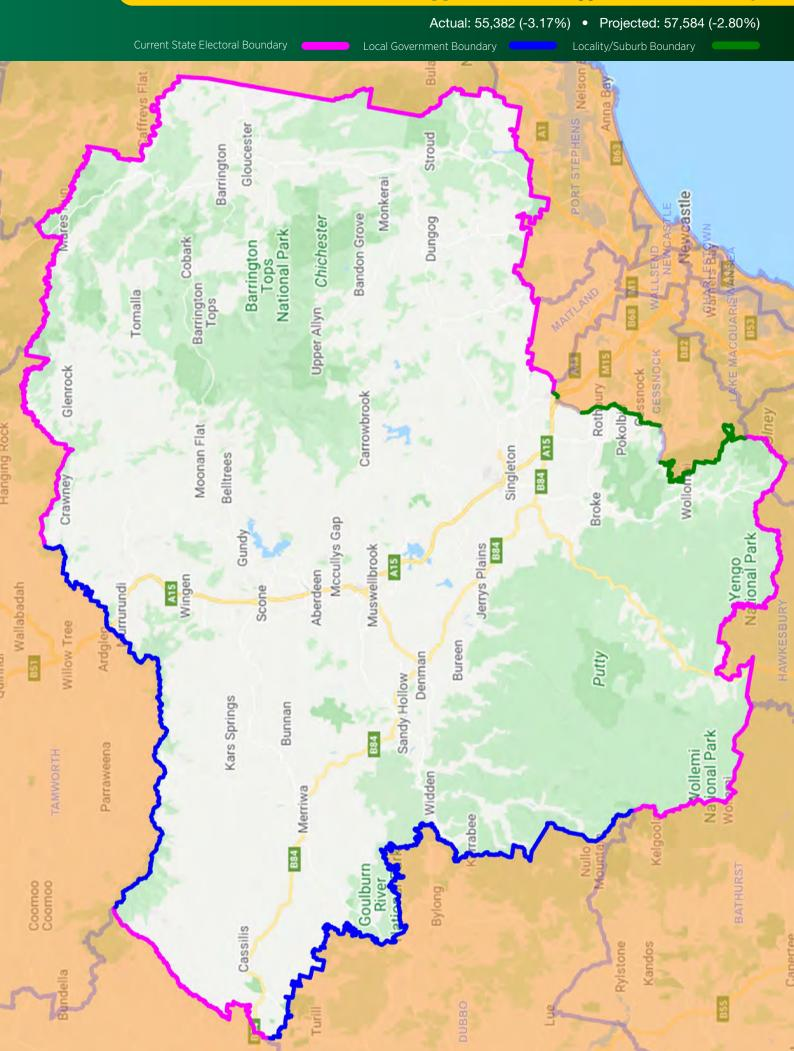
## **Electoral District of The Entrance** - NO CHANGE

Actual: 56,026 (-2.04%) • Projected: 57,793 (-2.45%)

Current State Electoral Boundary Local Government Boundary Locality/Suburb Boundary 449 Blue Ba The Entrance Pelican Feeding © Long Jetty A49 874 Killarney Vale 449 Central Coast Tumbi Umbi B74 Fountaindale Mount Elliot Lisarow PACIFIC HAM Ourimbah Pacific Hwy Niagara Park Reiliney Cres Wyoming

## **Electoral District of Tweed** - NO CHANGE Actual: 57,412 (+0.38%) • Projected: 59,202 (-0.07%) Current State Electoral Boundary Local Government Boundary lle Mr. Coolangatio Currumbin Valley Tweed Heads Tallebudgera Valley Tweed Heads South Bilambil Heights Banora Point Carool Chinderah M1 Kingsgliff ek umbulgum Dungay obys Creek Condong Duranbah Creek Murwillumbah Boganga Cabarita Beach Hastings Point LISMORE M1 Mooball Pottsvil e National Park Stokers Siding Uki Burringbar Upper Chowan Cree Burringbar Wooyung Yelgun Mount

# **Electoral District of Upper Hunter** - Suggested New Boundary



### **Electoral District of Vaucluse** - Suggested New Boundary Actual: 59,944 (+4.81%) • Projected: 61,465 (+3.75%) Current State Electoral Boundary Locality/Suburb Boundary SPIT JUNCTION Cremorne Middle Head Mosman ornby Lighthouse Anddle Head Rd GEORGES HEIGHTS Georges Head CLIFTON GARDENS Watsons Cremorne Point NORTH SHORE Taronga Zoo Sydney Gap Park Bradleys Head Parsley Bay Reserve Nielsen Park Vaucluse Point Darling Point Point Piper Elizabeth Bay Dover Heights Rushcutt Rose Bay Double Bay Bell Bellevue Hill SYDNEY addington oollahra Old South North Bondi BEN BUCK ER Bondi B Bondi Centennial Bondi to Bronte Coastal Walk Centennial Park Waverley Queens Park Fearnley

# **Electoral District of Wagga Wagga** - NO CHANGE

Actual: 55,534 (-2.90%) • Projected: 57,344 (-3.21%) Current State Electoral Boundary Local Government Boundary Locality/Suburb Boundary National P. Bown Brindabe Maragle National Park emai Providence Binalong Bookham Bondo Burrinjuck Galong Goobarragandra Yarrangob Jugiong Man Cabramurra Harden Talbingo 872 Tumut Coolac Paddys River Wallendbeen Gocup Batlow Gundagai M31 Adelong Тоота A41 Cootamundra Green Hills Tumbarumba Towong Mannus Nangus Bethungra Mundarlo Pine Mountain National Park Carabost Marinna Illabo Burrowa -Combaning Tarcutta Borambola Wantagong Kyeamba Junee Billabong Little Wagga Wagga Pulletop Woomargama Holbrook A41 Berry Jerry Coolamon Bowna Currawarna Yerong Creek Culcairn A41 French Park Walla Walla Aatong Wodonga Burrumbuttock Grong Grong ore Lockhart Brocklesby Sandigo Urangeline Rand Narrandera Bidgeemia Rutherglen -DARLING Corobimilla Ve Yanco Leeton dah

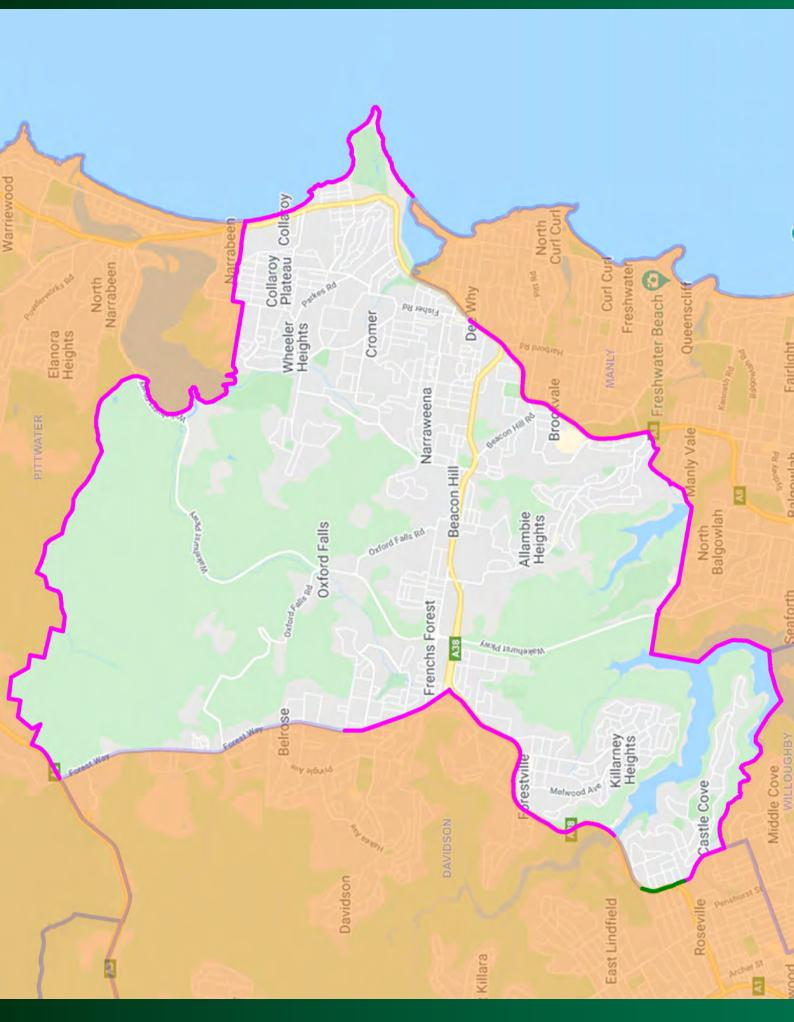
# **Electoral District of Wakehurst** - Suggested New Boundary

Actual: 57,069 (-0.22%) • Projected: 57,269 (-3.33%)

Current State Electoral Boundary

Local Government Boundary

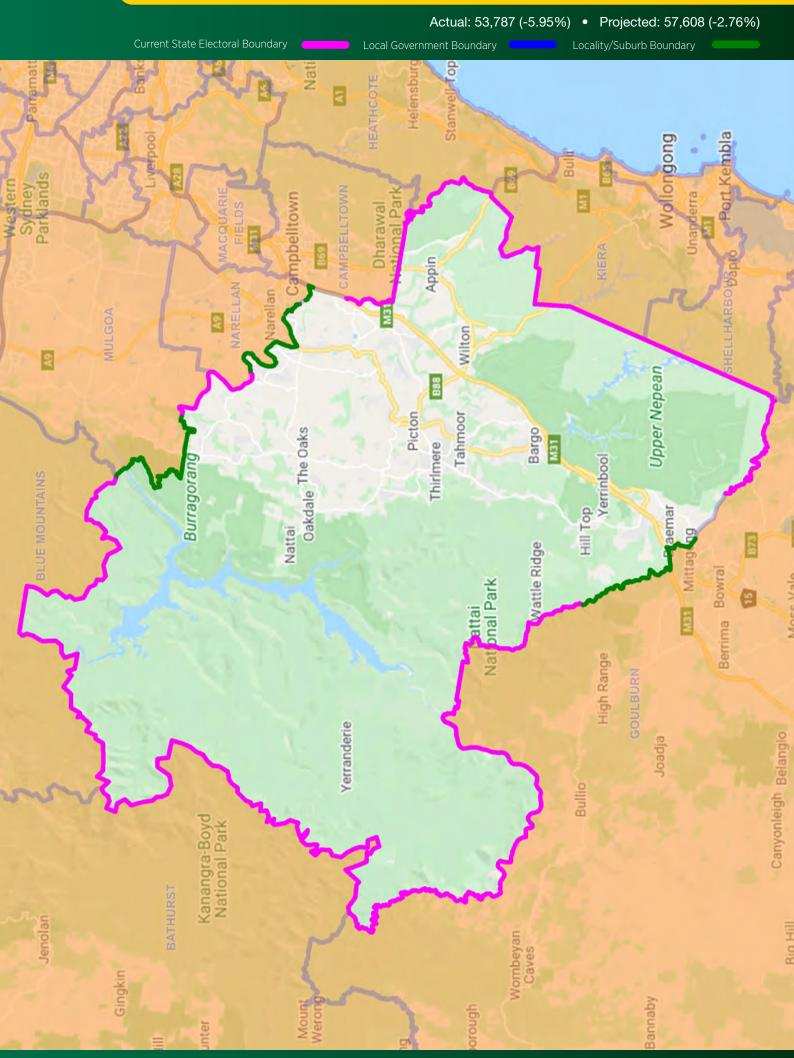
Locality/Suburb Boundary



## **Electoral District of Wallsend** - Suggested New Boundary Actual: 58,074 (+1.54%) • Projected: 59,556 (+0.53%) Current State Electoral Boundary Local Government Boundary Locality/Suburb Boundary Heatherbra Thornton A43 MAITLAND Woodberry eresfield Tarro A1 368 Tomago, Black Hill Hexham Lenaghan Stockrington Koorag Fletcher Islan **/11** Maryland NEW Minmi npton University of Newcastle Mayfield Wallsend Waratah Cameron Park Isend A15 A37 John Hunter Hospital B89 Lambton Ro Edgeworth Glendale New Lambton Adamstown rgenton daldiff Kotara Boolaroo CHARLESTOWN

### **Electoral District of Willoughby** - Suggested New Boundary Actual: 59,079 (+3.30%) • Projected: 60,054 (+1.37%) SP Cremorne Murdoch St Castlecrag Neutral Bay Northbridge M1 Ernest Sy 88 Cammeray IW Middle Cove And Walses Edinburgh Rd Sailors Bay Rd Castle Cove Willoughby North Sydney Crows Nest Flat Rock Dr Alpha Rd Brook St Mowbray Rd Naremburn Chandos St Willoughby ž Willoughby Rd Ararmon Rd St Leonards Wollstonecraft W 15 Kaupks Roseville M2 GORE HILL Artarmon Pacific Hwy Ped REDMON Man Chatswood Wowbray Rd W Nonthwood A Lindfield Lane Cove North Lane Cove Longueville Chatswood Riverview Lane Cove West WEST LINDFIELD **Linley Point** nters Hill

# **Electoral District of Wollondilly** - Suggested New Boundary



# **Electoral District of Wollongong** - Suggested New Boundary Actual: 57,705 (+0.90%) • Projected: 59,430 (+0.31%) Current State Electoral Boundary Corrin M1 Mount Keira Fairy Meadoy Cordeaux North Keiraville Wollongong W **KIERA** Wollongong Kembla Heights Figtree Illawarra Cordeaux Heights Escarpment B65 Farmborough Unanderra 8 Heights M1 B65 embla Grange Berkeley Port Kembla e Heights oto Primbee Koonawa **B65** HELLHARBOUR Windang Yallah.

## **Electoral District of Wyong** - NO CHANGE Actual: 57,913 (+1.26%) • Projected: 61,379 (+3.60%) Local Government Boundary Locality/Suburb Boundary Murrays B Catherin Hill Bay Gwandalan Munmorah Wangi Wangi Norah Head Lake Budgev Toukley Gorokan Lake Haven Morisset Charmhaver A43 Pacific Mwy Central Coast Cooranbong B70 Tuggerah Mandalong Martinsville Mardi Pacific My Jilliby Surimbah Lemon Tre Little Jilliby Dooralong Wyong Creek Ourimbah Jilliby m Grove Ravensdale Yarramalong Olney Some Cedar Brush Creek Peats Ridge Mangrove Central Mountain Mangrove iura Mcpherson fangrove Creek

evo. er

